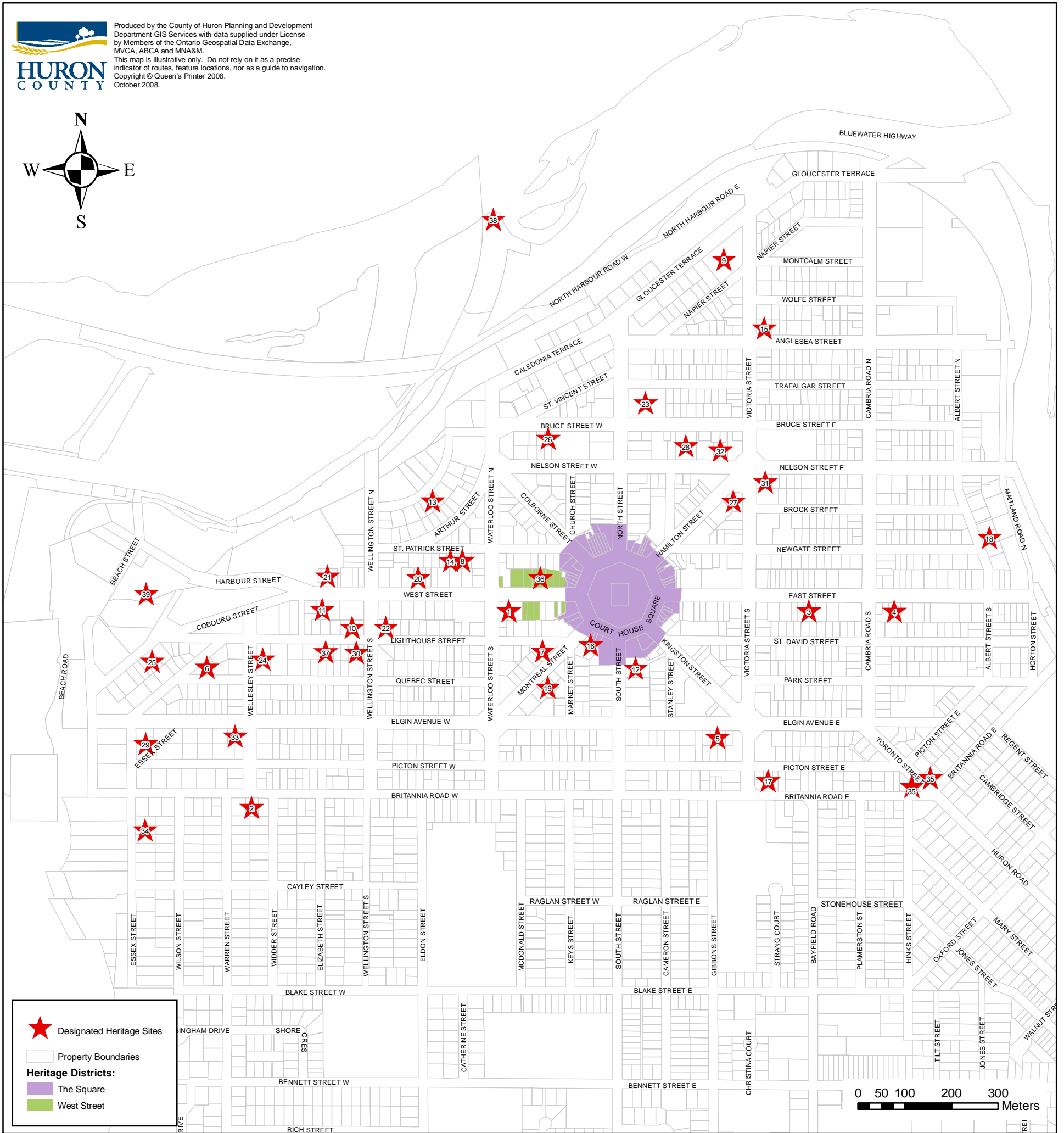



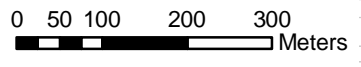
Schedule D - Heritage Districts & Designated Sites in Goderich



Produced by the County of Huron Planning and Development
 Department GIS Services with data supplied under License
 by Members of the Ontario Geospatial Data Exchange,
 MVCA, ABCA and MNA&M.
 This map is illustrative only. Do not rely on it as a precise
 indicator of routes, feature locations, nor as a guide to navigation.
 Copyright © Queen's Printer 2008.
 October 2008.



★ Designated Heritage Sites
 Property Boundaries
Heritage Districts:
 The Square
 West Street



#	Location	Description	#	Location	Description
1	57 West St	Town Hall	21	168 West St	The Harbour Park Inn
2	191 Britannia Rd W	Hutchinson House	22	19 Wellington St S	Lewis House
3	108 East St	Captain Dancy House	23	110 North St	Huron County Museum
4	156 East St	Henry Horton Cottage	24	203 Lighthouse St	Wellesley/Wilson House
5	58 Elgin Ave E	Whitely House	25	263 Cobourg St	Blake House
6	37 Essex St	Lawson House	26	39 Bruce St W	Duern Residence
7	52 Montreal St	Goderich Public Library	27	80 Hamilton St	Sloane/Cooper House
8	87 St Patrick St	Seegmiller House	28	35 Nelson St E	Galt House
9	181 Victoria St N	Huron Historic Gaol	29	85 Essex St	The Judges' House
10	20 Wellington St S	Strachan House	30	34 Wellington St S	Ford House
11	169 West St	Hand's Bakery	31	66 Victoria St N	Hunter House
12	35 South St	Polley's Livery Stable	32	55 Nelson St E	Acheson House
13	133 St Georges Cres	Griffin/Geary House	33	82 Wellesley St	Tom House
14	97 St Patrick St	Garvey House	34	135 Essex St	The Cottage
15	148 Victoria St N	Samuel Platt House	35	Toronto at Britannia	The Pillars
16	33 Montreal St	Gibbons Townhouse	36	46 West St	Former Bank of Upper Canada
17	86 Picton St E	Robert Gibbons House	37	165 Lighthouse St	Lancaster House
18	34 Albert St N	Warnock House	38	Menesetung Bridge	Menesetung Bridge
19	65 Montreal St	Garrow House	39	Harbour Quay	Former CPR Station
20	116 West St	Moffat House/The Apartments			